2019 Summary Indicators





Food and Agriculture Organization of the United Nations

## **TIMOR-LESTE 1st AGRICULTURAL CENSUS HIGHLIGHTS**

#### Household agricultural holdings

Timor-Lest is composed of two administrative units with the smallest unit of administration defined as the suco, followed by sub-municipalities. Timor Leste's 452 villages are clustered within 64 sub-municipalities, which are grouped within 13 municipalities.



#### LISTING OF HOUSEHOLDS AND INSTITUTIONS





1 208 070



213 417

141 141





597

Number of enumeration areas (EAs)

Population enumerated

Number of households listed Number of agriculture household holdings listed

Number of farm institutions listed

### AGRICULTURAL HOLDINGS AND LAND TENURE



141 141 Households listed with agricultural holdings<sup>1</sup>

216 180 ha. Area of all household agricultural holdings including homesteads



597 Institutional holdings<sup>2</sup> listed

**3 070** ha. Area of institutional farm holdings



Households with agricultural holdings to total households listed




# Households engaged in growing of

crops on agricultural lands to total households with agricultural activities

- <sup>1</sup> Defined as an economic unit under single management with one of the following: a minimum of 200 m<sup>2</sup> (0.02 ha) of land used for agricultural production; a minimum of two large livestock; a minimum of three small livestock; or a minimum of 10 poultry. Defined as agricultural entities operated by a corporation, a religious/non-profit institution (e.g. church, trust), cooperative/community or a government
- institution engaged in farming.

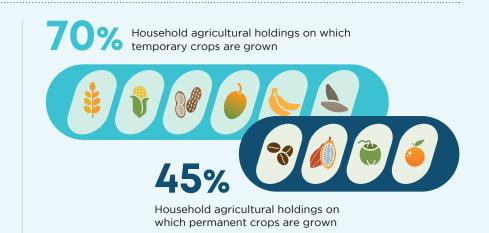
#### AGRICULTURAL HOLDINGS AND LAND TENURE (CONTINUED)





**1.53 ha.** is the average area of household agricultural holdings in Timor Leste





Percentage of household agricultural holdings with 1 to 3 parcels

Average number of parcels per household agricultural holding




Average area per parcel of household agricultural holding

**holdings owned** (with Portuguese, or Indonesian certification, or with other *numero referensia* or certificate, or owned without certification)

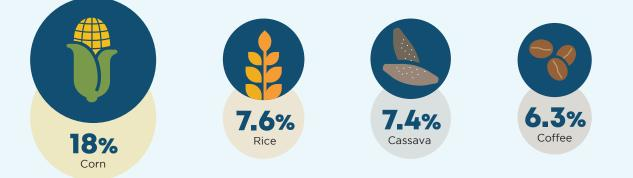
Parcels of agricultural household



### **CROP CULTIVATION**



Percentage of area (gross) planted with crops from the total cultivated area of household agricultural holdings



**Area (gross) under systems of planting/cropping** from the total cultivated area of household agricultural holdings

**66.4%** Scatter cropping








who tilled their land

Percentage of households reporting cultivation

**51%** of households did not till their land



67% of households used conventional tillage



**33%** of households tilled land with machine power





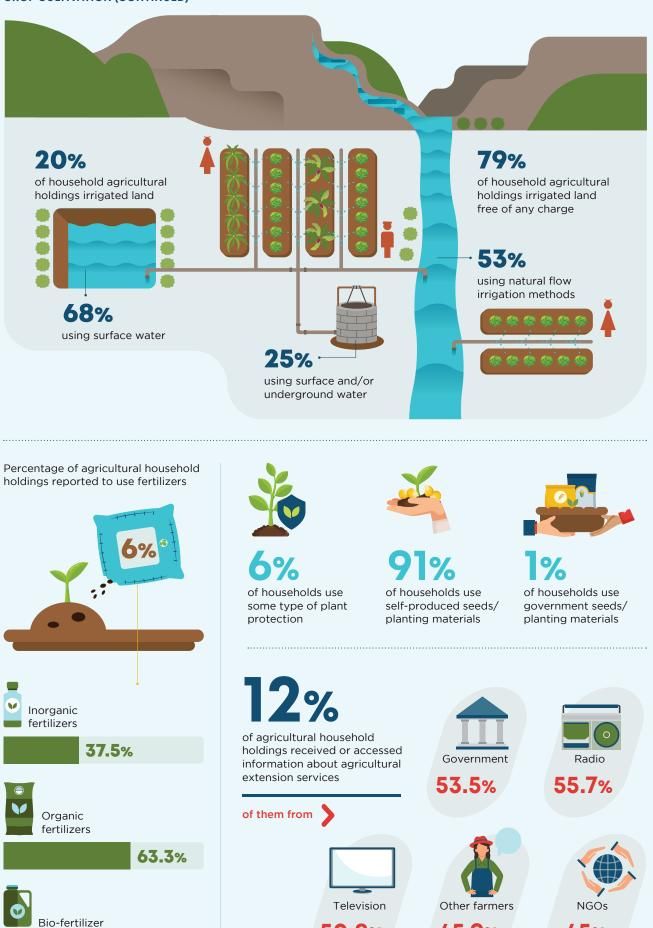


63% of households tilled land with manual power

TIMOR-LESTE 1st AGRICULTURAL CENSUS HIGHLIGHTS 3

#### **CROP CULTIVATION (CONTINUED)**

3.4%



50.8%

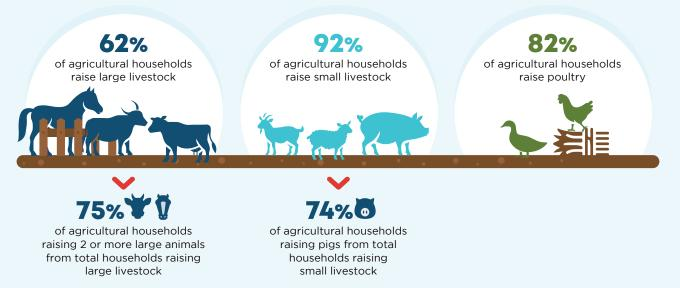
45%

45.9%

### LIVESTOCK AND POULTRY REARING

95% of agricultural households keeping or raising livestock and/or poultry to total number of agricultural households

#### Among those households keeping or raising livestock:



#### Average number of livestock and poultry birds raised or kept per agricultural households keeping:







57%

of agricultural households rearing **fewer than 10 poultry birds** 



of agricultural households rearing **50 or more poultry birds** 



of Agricultural Households report using veterinary services from total agricultural households keeping or raising poultry

## **FISHING AND AQUACULTURE** 76 Households engaged in fishing and/or aquaculture

## 4405

Households engaged in fishing from the agriculture households





of households did not use any vessel for fishing





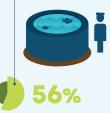
of households engaged in fishing for consumption



Households engaged in aquaculture

## 4 5 4 3

Households engaged in aquaculture from agriculture households



of households engaged in aquaculture for few days to few weeks over the last 12 months

## AGRICULTURAL HOUSEHOLDS AND POPULATION



Sex ratio (per 1 000) among population of households with agricultural holdings





6% of female heads to total

female population

29% of male heads to total male population





of population aged 3 years or more who completed education to secondary level and above



**FAO Representation** in **Timor-Leste**